# VILLAGE OF THREE OAKS 2020 STREET RESURFACING **OVERALL MAP**

Chestnut St **Division 1: Cherry St** between Walnut and Buckeye

**Division 5**: **Hickory St** can ore St L between Sycamore and Maple

ago

e

**Division 6: Central Ave** between Elm and DPW Bldg

0

Neli

Hickory S all E Beech St

Ō

12

Indiana St

**Division 4**: Sycamore St between Hickory and Chamberlain

Three Oaks

Maple St

E Locust St

S

Pine St

Walnut St

S

erry

Ö

N EIm

S

Buckeye St

S

Elm St Oak St Cedar Magno

Michigan St

Indiana St

**Division 2:** Michigan St between Cedar and Tulip

> **Division 3**: **Tulip Dr** between Paw Paw to dead end

E

A N

Google Earth

Orchid St

3000 ft

## CHERRY ST BETWEEN WALNUT ST AND BUCKEYE ST

WALNUT ST

### **LEGEND**



Milling and Resurfacing Llmits

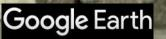


Curb and Gutter, Conc, Det C4



Driveway, Nonreinf Conc, 6 inch

CHERRY ST



© 2020 Google

BUCKEYE ST

100 ft

N

MICHIGAN ST BETWEEN CEDAR ST AND TULIP ST

-

31.1

Cedar St

2

#### **LEGEND**




Milling and Resurfacing LImits



Curb and Gutter, Conc, Det C4



Driveway, Nonreinf Conc, 6 inch



E Indiana Ave

E Indiana St

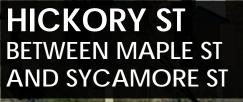
300 ft

AN

0



© 2020 Google



Sycamore St E

1C





-

200 ft

- 64

5 Ft Curb Replacement Milling and Resurfacing Llmits



Curb and Gutter, Conc, Det C4

....

N

Google Earth

Maple St

© 2020 Google

## TULIP ST BETWEEN PAW PAW ST AND DEAD END

E

E

#### **LEGEND**



Milling and Resurfacing Llmits



Curb and Gutter, Conc, Det C4



Driveway, Nonreinf Conc, 6 inch

E Indiana Ave

E Indiana St

n

ee Oaks Woods Way

© 2020 Google

500 ft

N

